

KITTITAS COUNTY COMMUNITY DEVELOPMENT SERVICES

411 N. Ruby St., Suite 2, Ellensburg, WA 98926 CDS@CO.KITTITAS.WA.US Office (509) 962-7506 Fax (509) 962-7682

Building Partnerships - Building Communities

February 18, 2010

Chris Cruse Cruse & Associates P.O. Box 959 Ellensburg, WA 98926

RE: Stewart Administrative Segregation, SG-09-00012

Map Number:

18-19-24030-0005 (11774)

Dear Mr. Cruse,

Community Development Services is in receipt of the above referenced application. The application has been deemed complete and **preliminary approval** is hereby granted. Pursuant to Kittitas County Subdivision Code Chapter 16.08.015, please note the following items must be completed prior to final approval of the administrative segregation and must be submitted to our offices for review:

- 1. A legal description or survey displaying the new acreage and lot dimensions of each parcel and appropriate access easements must be submitted to our office prior to final approval.
- Full year's taxes need to be paid for all tax parcel numbers per requirement of the Kittitas County Treasurer's Office.
- 3. This property is within the boundaries of the Kittitas Reclamation District. The applicant will need to comply with all KRD requirements prior to final approval of the Administrative Segregation.
- 4. Please refer to the attached Kittitas County Public Works Memo for information regarding additional requirements.

If you have any further questions, please feel free to contact me at (509) 933-8274.

Sincerely,

Jeff Watson Staff Planner

Attachments via E-Mail to: cruseandassoc@kvalley.com

Segregation Application

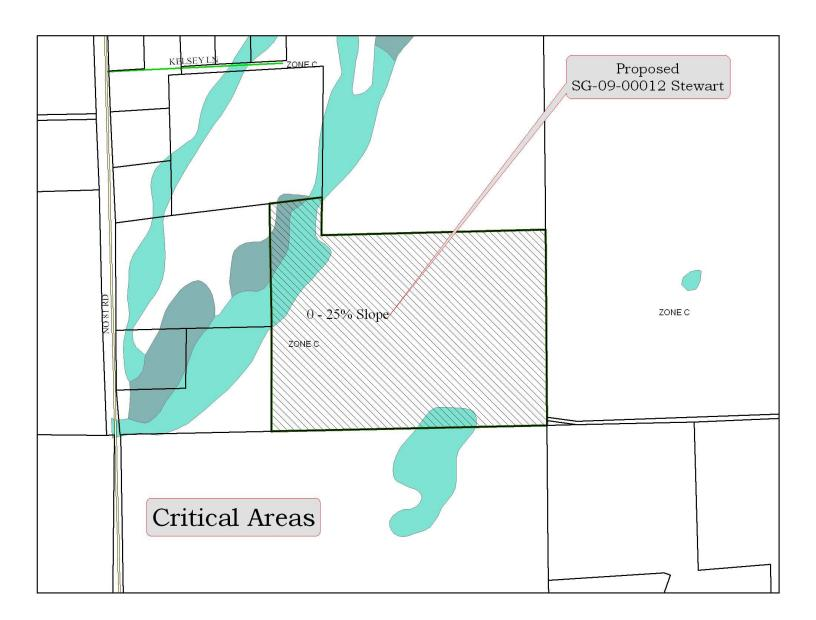
Preliminary Segregation Drawings

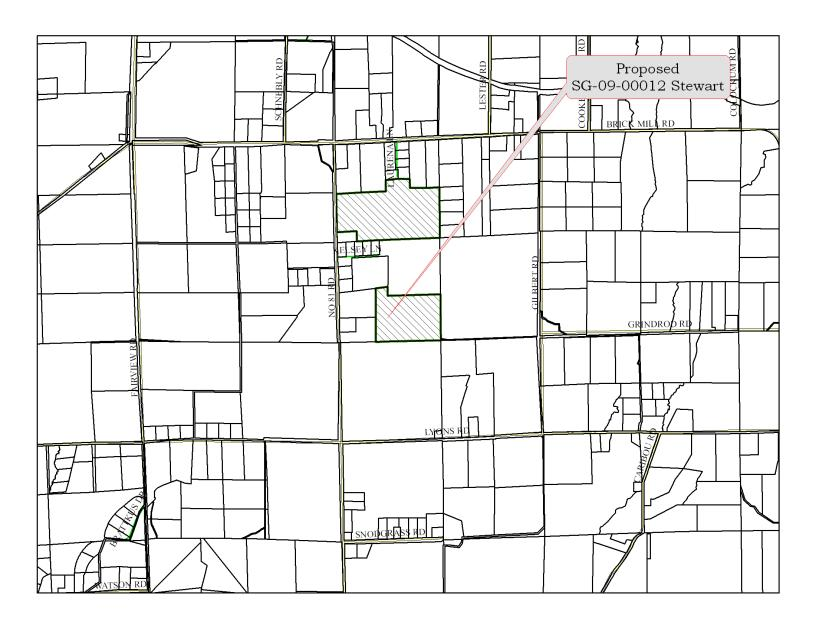
Kittitas County Public Works Comments

Segregation Preliminary Submittal Requirements For:

SG-09-00012 Stewart

Date Received: June 4, 2009		
Review Date: July 7, 2009		
Map Number: 18-19-24030-0005 Parcel Number	: 11774	
Planner: Jeff Watson Zoning: Commercial Agri	culture	
▼ Fee Collected		
▼ Second Page of Application turned in (Contact	Page)	
№ 8.5 X 11 Preliminary Plat Map		
Parcel History (Required for Comm Ag & Ag	20 if < 20 Acres)	
Subdivision conforms to the county comprehen	nsive plan and all z	oning regulations
▼ Located within Fire District Fire District	2 (Rural Ellensbur	g)
✓ Located within Irrigation District KRD		
School District Kittitas School District		
In UGA No		
Critical Areas		
○ Yes	Environment:	
○ Yes ○ No Within a FIRM Floodplain	Panel #:	
○ Yes • No Within a PHS Habitat	Habitat Type:	
• Yes • No Wetland in Parcel	Wetland Type:	PEMC POWHH PEMA
○ Yes ○ No Seismic Rating	Category:	
○ Yes ○ No Within Coal Mine Area		
○ Yes ⓒ No Hazardous Slope in Parcel	Category:	
○ Yes	Zone:	
○ Yes ○ No Adjacent toForest Service Roa	d Road:	
○ Yes ○ No Adjacent to BPA Lines or Ease		
C Yes No Within 1000' of Mineral Land of		







199712230050

PART OF THE SOUTHWEST QUARTER OF SECTION 24, TOWNSHIP 18 NORTH, RANGE 19 EAST, W.M.



LEGEND

SET 5/8" REBAR W/ YELLOW CAP - LS 18092 FOUND PIN & CAP FENCE WELL

GRAPHIC SCALE



LEGAL DESCRIPTIONS

ORIGINAL PARCEL DESCRIPTIONS

PARCELS B, C AND D OF THAT CERTAIN SURVEY AS RECORDED OCTOBER 14, 1996 IN BOOK 22 OF SURVEYS AT PAGE 99, UNDER AUDITOR'S FILE NO. 199610140023, RECORDS OF KITTITAS COUNTY, STATE OF WASHINGTON; BEING A PORTION OF THE SOUTHWEST QUARTER OF SECTION 24, TOWNSHIP 18 NORTH, RANGE 19 EAST, W.M., IN THE COUNTY OF KITTITAS, STATE OF WASHINGTON.

PARCEL E

PARCEL E OF THAT CERTAIN SURVEY AS RECORDED DECEMBER 23, 1997 IN BOOK 23 OF SURVEYS AT PAGE 14 UNDER AUDITOR'S FILE NO. 1997/123.000. RECORDS OF KITTITAS COUNTY, STATE OF WASHINGTON; BEING A PORTION OF THE SOUTHWEST QUARTER OF SECTION 24, TOWNSHIP 18 NORTH, RANGE 19 EAST, W.M., IN THE COUNTY OF KITTITAS, STATE OF

PARCEL F

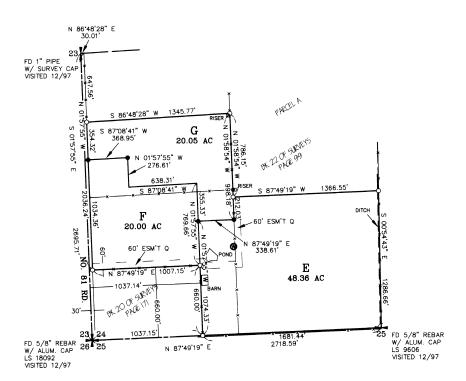
PARCEL F OF THAT CERTAIN SURVEY AS RECORDED DECEMBER 23, 1997 IN BOOK 23 OF SURVEYS AT PAGE YY UNDER AUDITOR'S FILE NO. 19971223 2529.

RECORDS OF KITTITAS COUNTY, STATE OF WASHINGTON;
BEING A PORTION OF THE SOUTHWEST QUARTER OF SECTION 24, TOWNSHIP 18 NORTH, RANGE 19 EAST, W.M., IN THE COUNTY OF KITTITAS, STATE OF WASHINGTON.

PARCEL G

PARCEL G OF THAT CERTAIN SURVEY AS RECORDED DECEMBER 23, 1997 IN BOOK 23 OF SURVEYS AT PAGE

YY, UNDER AUDITOR'S FILE NO. 19971223 RECORDS OF KITTITAS COUNTY, STATE OF WASHINGTON; BEING A PORTION OF THE SOUTHWEST QUARTER OF SECTION 24, TOWNSHIP 18 NORTH, RANGE 19 EAST, W.M., IN THE COUNTY OF KITTITAS, STATE OF



NOTES:

- 1. THIS SURVEY WAS PERFORMED USING A TOPCON GTS-3C TOTAL STATION. THE CONTROLLING MONUMENTS AND PROPERTY CORNERS SHOWN HEREON WERE LOCATED, STAKED AND CHECKED FROM A CLOSED FIELD TRAVERSE IN EXCESS OF 1:10,000 LINEAR CLOSURE AFTER AZIMUTH ADJUSTMENT.
- 2. THIS SURVEY MAY NOT SHOW ALL EASEMENTS WHICH MAY PERTAIN TO THIS PROPERTY.
- 3. FOR SECTION SUBDIVISION, CORNER DOCUMENTATION AND VISITATION DATES, BASIS OF BEARINGS AND ADDITIONAL SURVEY INFORMATION, SEE BOOK 22 OF SURVEYS, PAGE 99, AND THE SURVEYS REFERENCED
- 4. THE PURPOSE OF THIS SURVEY IS TO FACILITATE A BOUNDARY LINE ADJUSTMENT.

AUDITOR'S CERTIFICATE

Filed for record this 23RD day of DECEMBER,

1997, at _ 4:22 _ 1.M., in Book 23 of Surveys,

at page(s)_44__at the request of Cruse & Nelson.

BEVERLY M. ALLENBAUGH by: __ KITTITAS COUNTY AUDITOR

SURVEYOR'S CERTIFICATE

This map correctly represents a survey made by me or under my direction in conformance with the requirements of the Survey Recording Act at the request of STEVE WILLARD of 1997.

DAVID P. NELSON Professional Land Surveyor License No. 18092

DECEMBER 23, 1997 DATE

XX

X X

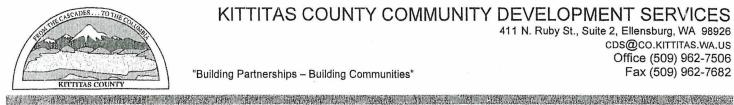


PROFESSIONAL LAND SURVEYORS

CRUSE & NELSON

P.O. Box 959 217 E. Fourth St. Ellensburg, WA 98926 (509) 925-4747

WILLARD PROPERTY



KITTITAS COUNTY COMMUNITY DEVELOPMENT SERVICES

411 N. Ruby St., Suite 2, Ellensburg, WA 98926 CDS@CO.KITTITAS.WA.US Office (509) 962-7506 Fax (509) 962-7682

"Building Partnerships - Building Communities"

PERMIT NUMBER: SG-09-00012

KITTITAS COUNTY REQUEST FOR PARCEL SEGREGATION, PARCEL COMBINATION AND BOUNDARY LINE ADJUSTMENT

Assessor's Office Kittitas County Courthouse 205 W 5th, Suite 101 Ellensburg, WA 98926

Community Development Services Kittitas County Permit Center 411 N Ruby, Suite 2 Ellensburg, WA 98926

Treasurer's Office Kittitas County Courthouse 205 W 5th, Suite 102 Ellensburg, WA 98926

KITTITAS COUNTY ENCOURAGES THE USE OF PRE-APPLICATION MEETINGS. PLEASE CONTACT COMMUNITY DEVELOPMENT SER∜ICES TO SET UP A PRE-APPLICATION MEETING TO DISCUSS A PROPOSED PROJECT.

PLEASE TYPE OR PRINT CLEARLY IN INK. ATTACH ADDITIONAL SHEETS AS NECESSARY. PURSUANT TO KCC 15A.03.030, A COMPLETE APPLICATION IS DETERMINED WITHIN 28 DAYS OF RECEIPT OF THE APPLICATION SUBMITTAL PACKET AND FEE. THE FOLLOWING ITEMS MUST BE ATTACHED TO THE APPLICATION PACKET:

REQUIRED FOR SUBMITTAL

Unified Site Plan(s) of current lot lines and proposed lot lines with distances of all existing structures, well heads and septic drainfields. Signatures of all owners and/or applicants (if more than one).
OPTIONAL ATTACHMENTS
An original survey of the current lot lines. (Please do not submit a new survey of the proposed adjusted or new parcels until after preliminary approval has been issued.) Legal descriptions of the proposed lots. Assessor Compas Information about the parcels.
APPLICATION FEE:
\$760Administrative Segregation (\$630 CDS/\$130 FM) SEGREGATED INTO 2_LOTS, SEGREGATED FOREST IMPROVEMENT SITE "SEGREGATED" FOR MORTGAGE PURPOSES ONLY ELIMINATE (SEGREGATE) MORTGAGE PURPOSE ONLY PARCEL \$50 Combination COMBINED AT OWNERS REQUEST \$265 Major Boundary Line Adjustment (\$200 CDS/\$65 FM) B LA BETWEEN PROPERTIES IN SAME OWNERSHIP \$166 MINOR BOUNDARY LINE ADJUSTMENT (\$101 CDS/\$65 FM) B LA BETWEEN PROPERTY OWNERS BLA BETWEEN PROPERTY OWNERS BLA BETWEEN PROPERTY OWNERS ONLY PARCEL \$50 Mortgage Purposes Only Segregation
FOR STAFF USE ONLY
CATION RECEIVED BY: TAFF SIGNATURE) DATE: RECEIPT # AUTUM 02 2009 KITTITAS CO. COS

Name:	Charlie Stewart	
Mailing Addre	ss: 13112 195th Place SE	
City/State/ZIP	Issaquah, WA 98027	
Day Time Pho	ne: 206-419-7429	
Email Address		
	g address and day phone of authorized agent, if different from land owner of record: ed agent is indicated, then the authorized agent's signature is required a submittal.	
Agent Name:	Chris Cruse	
Mailing Addr	ess: P.O. Box 959	
City/State/ZII	Ellensburg, WA 98926	
Day Time Pho	962-8242 one:	÷
Email Addres	3:	
	*	
	s of property: 5102 No. 81 Rd	
Address:	Elloneburg WA 98926	
City/State/ZII	COM-AG	
Zoning Classi	ication:	
(1 parcel num		
18-19-24030	-0005 45.81 Ac. 20 Ac. and 25.81 Ac.	
	Applicant for Owner Purchaser Lessee	X Other
//		

Treasurer's Office Review				
Tax Status: By	: Kittitas County Treasurer's Office	Date:		
 () This segregation meets the requirement This segregation does meet Kittitas Coron This segregation does meet Kittitas Coron Deed Recording Vol Page () This "segregation" is for Mortgage Pur 	,	p. 16.04 Sec) 16.04.020 (5) ed: Yes No		
Card #: Last Split Date: Review Date: 7/7/2009 **Survey Approved:	Parcel Creation Date: Current Zoning District: By: Teff Watson By:	ERCIAL AGRICULTURE		

Notice: Kittitas County does not guarantee a buildable site, legal access, available water or septic areas, for parcels receiving approval for a Boundary Line Adjustment or Segregation.

NOTE:

BOUNDARY LINE ADJUSTMENT DEFINITION IN KITTITAS COUNTY CODE 16.08.055: Boundary line adjustments are not intended to make changes that result in increased development or density otherwise regulated by applicable land use codes. The resulting legal descriptions shall incorporate the original legal descriptions and the resulting change to those descriptions.



Kittitas County Assessor



Assessor

205 W 5th Ave Suite 101 Ellensburg, WA 98926 Phone: (509)962-7501 Fax: (509)962-7666

Property Summary (Appraisal Details)

Parcel Information

11774

Parcel Number: Map Number:

18-19-24030-0005

Situs:

05102 \NO 81 RD ELLENSBURG

Legal:

Tax District:

Open Space:

ACRES 45.81, CD. 10398-4; SEC. 24, TWP. 18, RGE. 19; Zipcode: PTN. SW1/4 (PTN. LOT E & PTN. LOT G, SURV.

B23/P44)

Ownership Information

Current Owner:

Address:

City, State:

ISSAQUAH WA

STEWART, CHARLIE

13112 195TH PLACE SE

98027-

Assessment Data

26 YES

1/1/1985

Deeded Acres: 45.81

Last Revaluation for Tax Year:

Open Space Date:

Senior Exemption:

Market Value

180,430 Land: 42,630 Imp: Perm Crop: 0

223,060 Total:

Land: Imp: Perm Crop: 20,350 42,630

Total:

62,980

Sales History

Date	Book & Page	# Parcels	Grantor	Grantee	Price
11-13-2007	2007-2386	1	EADS, THOMAS E ETUX	STEWART, CHARLIE	390,000
10-06-2004	2004-2485	1	BOWER, RAYMOND ETUX	EADS, THOMAS E ETUX	190,000
03-31-2000	10098	3	WILLARD, STEVE A	BOWER, RAYMOND ETUX	255,000
09-09-1999	8734	11	WILLARD, STEVEN A &	WILLARD, STEVE A	18,238
09-09-1999	8734	1	CONVERSION MISSING OWNERS	CONVERSION MISSING OWNERS	18,238
02-01-1997	3238	4	WILLARD, STEVEN A &	WILLARD, STEVEN A &	
02-01-1997	3237	4	WILLARD, STEVEN A &	WILLARD, STEVEN A &	
09-01-1996	2558	4	WILLARD, STEVEN A &	WILLARD, STEVEN A &	
07-01-1996	2089	4	WILLARD, STEVEN A-TRUSTEE	WILLARD, STEVEN A &	390,510
09-01-1991	3292900	5	WILLARD PER. REP., STEVEN	WILLARD, STEVEN A-TRUSTEE	
08-01-1991	3253700	4	MCCUNE ETUX, STANLEY M.	WILLARD PER. REP., STEVEN	262,500

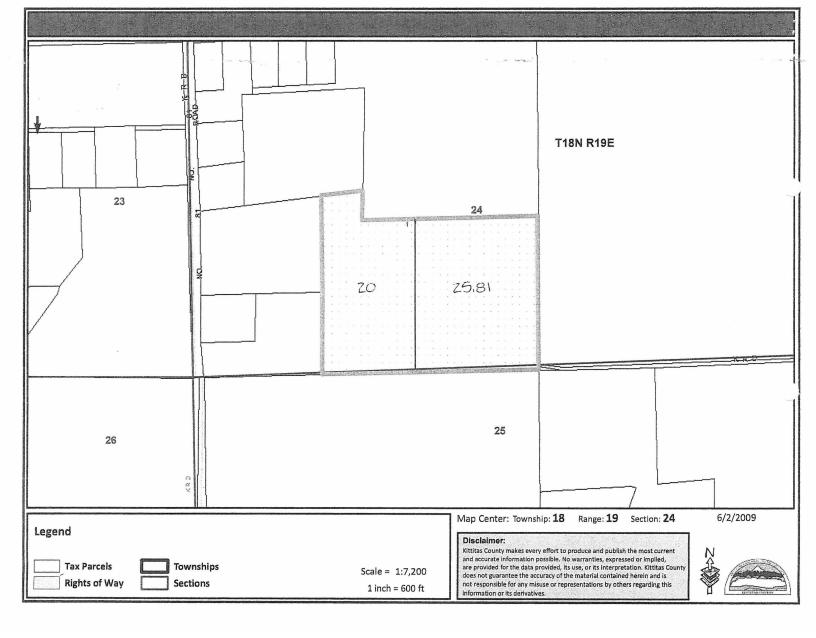
Building Permits


Permit No.	Date	Description	Amount
2009-00032	1/30/2009	MFH 1719 SOFT 09 FOR 10	

5 Year Valuation Information

Year	Billed Owner	Land	lmpr.	PermCrop Value	Total	Exempt	Taxable	Taxes
2009 STEWAR	T, CHARLIE	20,350	42,630	0	62,980	0	62,980	View Taxes
2008 STEWAR	T, CHARLIE	20,350	42,630	0	62,980	0	62,980	View Taxes

85,950





KITTITAS COUNTY PERMIT CENTER 411 N. RUBY STREET, ELLENSBURG, WA 98926

RECEIPT NO.:

00004914

COMMUNITY DEVELOPMENT SERVICES

(509) 962-7506

PUBLIC HEALTH DEPARTMENT

(509) 962-7698

DEPARTMENT OF PUBLIC WORKS

(509) 962-7523

Account name:

020821

Date: 6/4/2009

Applicant:

STEWART, CHARLIE

Type:

check

1105

Permit Number	Fee Description	Amount
SG-09-00012	ADMINISTRATIVE SEGREGATION	630.00
SG-09-00012	FM ADMINISTRATIVE SEGREGATION	130.00
	Total:	760.00